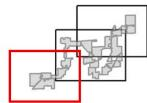


Heritage Wind Project

Town of Barre, Orleans County, New York

Figure 3-3: Municipal Boundaries and Temporary Road Improvements

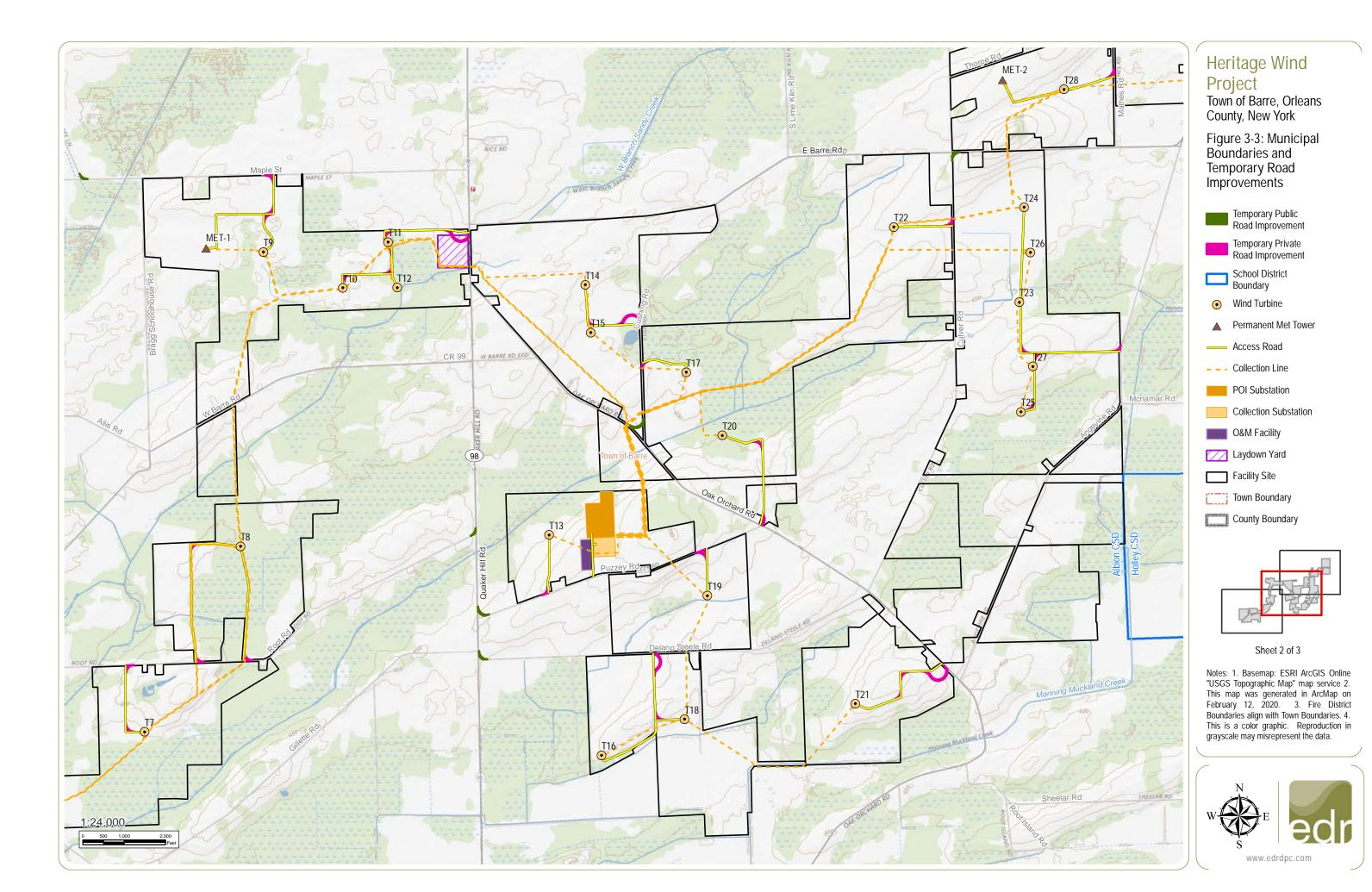
- Temporary Public Road Improvement
- Temporary Private Road Improvement
- School District Boundary
- BoundaryWind Turbine
- ____ Access Road
- - Collection Line
- Facility Site
- Town Boundary
- County Boundary

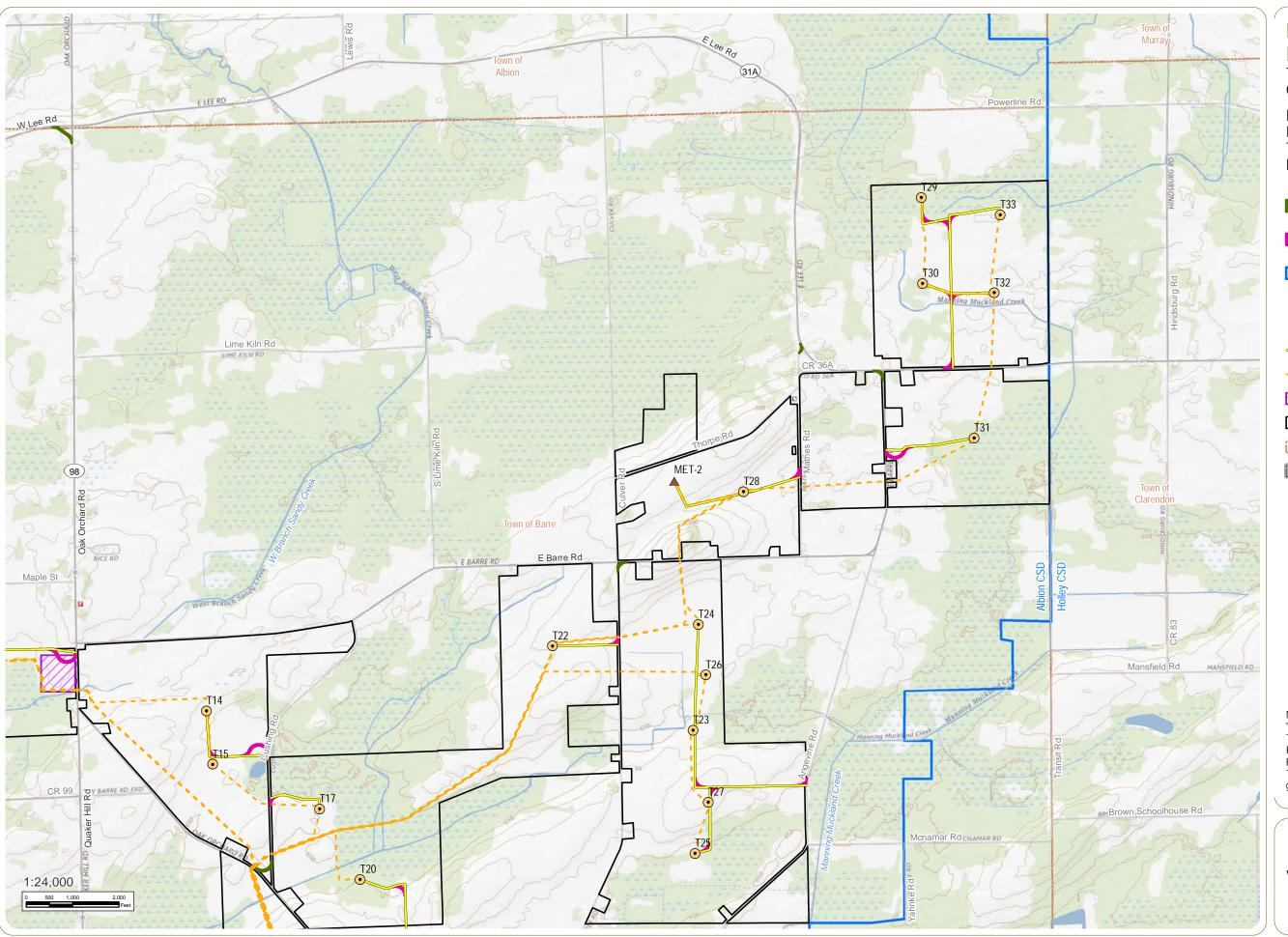


Sheet 1 of 3

Notes: 1. Basemap: ESRI ArcGIS Online "USGS Topographic Map" map service 2. This map was generated in ArcMap on February 12, 2020. 3. Fire District Boundaries align with Town Boundaries. 4. This is a color graphic. Reproduction in grayscale may misrepresent the data.





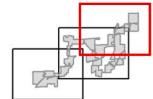


Heritage Wind Project

Town of Barre, Orleans County, New York

Figure 3-3: Municipal Boundaries and Temporary Road Improvements

- Temporary Public Road Improvement
- Temporary Private Road Improvement
- School District Boundary
- Wind Turbine
- ▲ Permanent Met Tower
- Access Road
- Collection Line
- Laydown Yard
- Facility Site
- Town Boundary
- County Boundary



Sheet 3 of 3

Notes: 1. Basemap: ESRI ArcGIS Online "USGS Topographic Map" map service 2. This map was generated in ArcMap on February 12, 2020. 3. Fire District Boundaries align with Town Boundaries. 4. This is a color graphic. Reproduction in grayscale may misrepresent the data.

